# St Mary's Church, Surrenden Road BH2022/02281

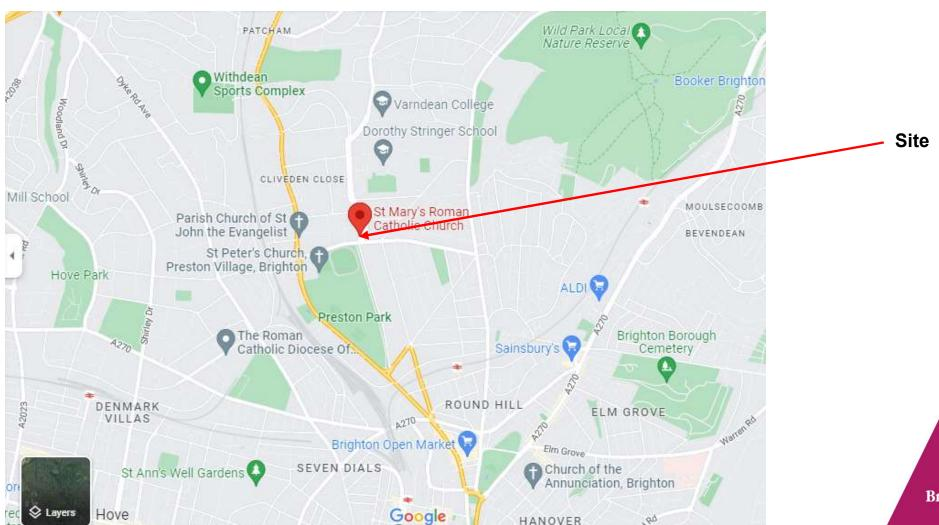


#### **Application Description**

• Change of use of part of the building from church pastoral centre (F.1) to nursery (E).



### Map of application site



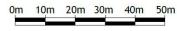


# **Existing Location Plan**





Site Location Plan 1:1250



1:1250 scale



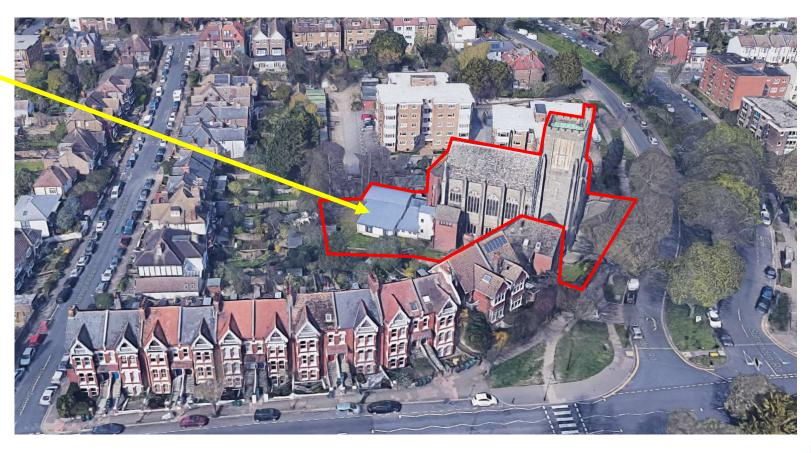
# Aerial photo(s) of site






### 3D Aerial photo of site

Building to be used (in part) for Nursery





# Street photo of site





# Street photo of site





#### Side access





# Other photos of site





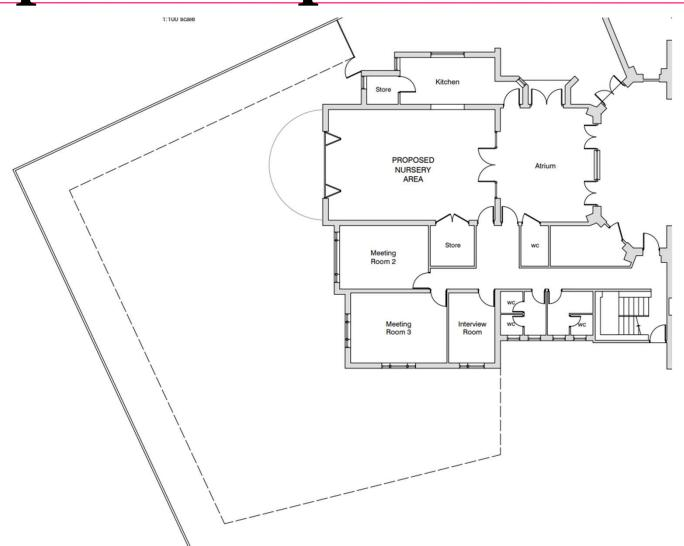
## Other photos of site



View of the garden showing bamboo fence, and area of the garden to the south of the offices.



### Proposed GF plan





# **Key Considerations in the Application**

- Principle of the Development
- Impact on Amenity of Neighbouring Residents
- Traffic Implications.



#### **Conclusion and Planning Balance**

- Principle of the change of use acceptable would not affect church use;
- No impact on heritage features no physical works proposed;
- Impact on amenity acceptable subject to conditions Noise Management Plan, hours of use;
- Cycle/buggy store provided highway impact acceptable.

**Recommend: Approval** 

